

Available online at www.sciencedirect.com



Sedimentary Geology 176 (2005) 167-193

Research paper

Sedimentary Geology

www.elsevier.com/locate/sedgeo

# Proterozoic sedimentation and volcanism in the Singhbhum crustal province, India and their implications

Rajat Mazumder\*

Geological Institute, Graduate School of Environment and Information Sciences, Yokohama National University, 79-7, Tokiwadai, Hodogaya Ku, Yokohama 2408501, Japan

Received 9 March 2004; received in revised form 8 November 2004; accepted 20 December 2004

#### Abstract

The Proterozoic volcano-sedimentary succession comprising successively younger Dhanjori, Chaibasa, Dhalbhum, Dalma and Chandil Formations of the Singhbhum crustal province, India records sedimentation and volcanism in a rapidly changing tectonic scenario. Cooling of the vast volume of Archaean Singhbhum granite possibly induced an isostatic readjustment. The associated tensional regime and deep-seated fractures controlled the formation of the Proterozoic Singhbhum basin.

The Dhanjori Formation unconformably overlies the Singhbhum granite and is entirely terrestrial, dominantly fluvial. At the base, the conglomerate deposits, coarse-grained sandstone, and shale represent the distal fringe of an alluvial fan complex. The rest of the formation including the volcaniclastic rocks consists almost entirely of fining-upward fluvial cycles. The base of the Dhanjori Formation is a sequence boundary and the formation itself represents a lowstand systems tract. The Dhanjori volcano-sedimentary succession displays evidence of having passed through passive, as well as, active phases of continental rifting with an increasingly important influence of volcanism on the sedimentation through time. The Chaibasa Formation sharply overlies the Dhanjori Formation and a transgressive lag demarcates their contact. The basal part of the Chaibasa Formation immediately overlying the transgressive lag deposit represents a transgressive systems tract while offshore shales that sharply overlie the shallow marine sandstones up-section represent marine flooding surfaces. The shallow marine subtidal sandstones bear an excellent record of sandwave migration and provide a rare opportunity to unlock the Late Palaeoproterozoic lunar orbital periodicities. Unlike the Chaibasa, the overlying Dhalbhum Formation is entirely terrestrial (fluvial-aeolian) indicating that the Chaibasa-Dhalbhum contact is a sequence boundary. The Dalmas, overlying the Dhalbhum Formation, represents concordant lava outpourings without any break in sedimentation; these lavas are genetically related to mantle plume upwelling in an intracontinental rift setting. The volcano-sedimentary package lying north of the Dalma volcanic belt (Chandil Formation) is of Mesoproterozoic age.

The entire Late Palaeoproterozoic volcano-sedimentary package displays post-depositional compressional deformation and greenschist to amphibolite facies metamorphism dated at ca. 1600 Ma, forming the so-called North Singhbhum fold belt. The volcano-sedimentary package lying south of the Dalma volcanic belt was pushed further south towards the Singhbhum granite batholith complex as a result of uplift related to the Dalma plume. The Singhbhum granite batholith acted as a rigid body. This

<sup>\*</sup> Present address: Department of Geology, Asutosh College, 92, S.P. Mukharjee Road, Kolkata 700026, India. *E-mail address:* mrajat2003@yahoo.com.

gave rise to a compressional stress regime that induced shearing/thrusting at ca. 1600 Ma along the Singhbhum Shear Zone. The Dalma plume magmatism was possibly part of a ~1600 Ma global tectono-thermal event. © 2005 Elsevier B.V. All rights reserved.

Keywords: Proterozoic; Singhbhum crustal province; Sedimentation; Volcanism; Palaeogeography; Sea level change

#### 1. Introduction

Detailed sedimentological and stratigraphic analyses of Precambrian supracrustal rocks are often problematic because of a fragmentary sedimentary record, post-depositional deformation and metamorphism (cf. Eriksson et al., 1998, 2001; Myers, 2004; Basu et al., 1981; Devaney, 2004)). Notwithstanding this, it has been demonstrated that sedimentary structures in metasedimentary rocks can be recognized and a modern sedimentological and stratigraphic evaluation can be conducted in many cases (Eriksson et al., 1988, 1994, 1998, 2001, 2004; Cristie-Blick et al., 1988; Bose et al., 1997; Catuneanu and Eriksson, 1999; Mueller and Corcoran, 2001; Mazumder and Sarkar, 2004 and references therein). The Precambrian volcano-sedimentary succession of the Singhbhum crustal province of the South Indian Block (SIB; Fig. 1a) is one of the few in the world that records sedimentation and volcanism at the Archaean-Proterozoic boundary (Acharyya, 1993, 2003a,b; Sengupta et al., 1997; Eriksson et al., 1999; Mazumder et al., 2000; Sengupta and Mukhopadhaya, 2000; Mazumder, 2002, 2003; cf. Condie, 1997; Mazumder and Arima, 2004).

Mukhopadhaya (2001) recently presented a detailed account of the growth and the temporal evolution of the Archaean nucleus of Singhbhum (encompassing various granitoids and the Meso- to Neoarchaean Iron Ore Group (IOG) supracrustals; see also Chakraborty and Majumder, 1986; Dasgupta et al., 1992; Acharyya, 1993; Chakraborty, 1996, and Mazumder et al., 2000 for an overview of the geology of the IOG rocks and Archaean evolutionary history of the Singhbhum crustal province). Although an effort has been made to understand the Proterozoic volcano-sedimentary evolutionary processes and contemporary basin tectonics by many authors working in various parts of the Singhbhum crustal province (Mathur, 1960; Naha, 1959, 1961, 1965; Naha and Ghosh, 1960; Gaal, 1964; Bhattacharya and Bhattacharyya, 1970; Sarkar and Deb, 1971; Yellur, 1977; Mukhopadhaya, 1976, 1984, 1990, 1994; Bhattacharya and Dasgupta, 1979; Gupta et al., 1980, 1982; Banerjee, 1982; Ghosh and Lahiri, 1983; Sarkar, 1984; Chakraborti and Bose, 1985; Mukhopadhaya et al., 1990; Bhattacharya, 1991; Gupta and Basu, 1991, 2000; Sarkar et al., 1992; Bose, 1994, 2000; Blackburn and Srivastava, 1994; Saha, 1994; Virnave et al., 1994; Bose et al., 1997; Das, 1997; Mazumder, 1998, 2002; Bhattacharya and Bandyopadhaya, 1998; Mazumder et al., 2000; Mazumder and Sarkar, 2004), critical analysis of the Singhbhum Proterozoic supracrustals and a synthesis thereof, remain difficult (cf. Sengupta and Mukhopadhaya, 2000; Gupta and Basu, 2000; Zhao et al., 2002, 2003a,b; Mazumder, 2003; Acharyya, 2003a,b). This paper presents a stratigraphic and sedimentological analysis of the Singhbhum Proterozoic supracrustal rocks in terms of sea level change, palaeogeographic shifts, volcanism and contemporary basin tectonics, along with their implications.

#### 2. Geological background

The Singhbhum crustal province, covering the Singhbhum district of Bihar (now Jharkhand) and a part of north Orissa, exposes a vast tract of Precambrian rocks occupying an area of approximately 50,000 km<sup>2</sup> (Fig. 1a, b). The lack of any fossil record except for some rare alleged organo-sedimentary structures, stromatolites, makes any attempt to determine temporal constraints of these rocks solely dependent on isotope geology (cf. Sengupta and Mukhopadhaya, 2000; Mukhopadhaya, 2001). Isotopic data from rocks of this crustal province, although meagre, indicate an age range from 3500 Ma to 1400 Ma (Sharma et al., 1994; Goswami et al., 1995; Mishra et al., 1999; Sengupta et al., 2000; Sengupta and Mukhopadhaya, 2000 and references

therein). Earlier workers identified three distinct petrotectonic zones in the Singhbhum crustal province (Fig. 1b; Bose and Chakraborty, 1994; Sarkar et al., 1992; Blackburn and Srivastava, 1994). From south to north, these are: (1) the southern Archaean granite– greenstone terrain (Acharyya, 1993; Sengupta et al., 1997; Mukhopadhaya, 2001), widely referred to as the "Singhbhum Granite Craton"; (2) the almost 200 km long North Singhbhum Fold Belt (NSFB) comprising the Dhanjori, Chaibasa, Dhalbhum, Dalma and Chandil Formations (cf. Gupta and Basu, 1991, 2000; Acharyya, 2003a,b), and (3) the extensive granite-gneiss and migmatite terrain in the north, known as the Chottanagpur Gneissic complex (CGC; Fig. 1b).

A zone of sheared and deformed rocks (the Singhbhum Shear Zone, SSZ; cf. Mukhopadhaya et al., 1975; Mukhopadhaya, 1984; Ghosh et al., 1985;

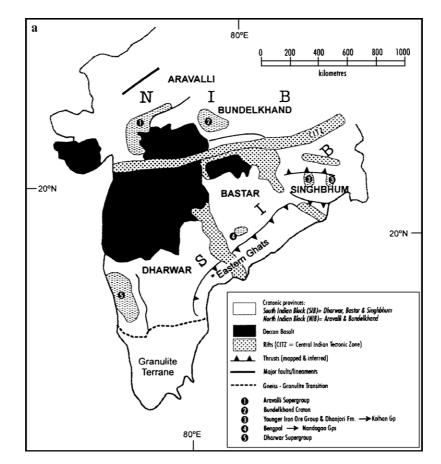


Fig. 1. (a) Map showing different crustal provinces constituting the Precambrian Indian craton (after Eriksson et al., 1999). The Singhbhum, Bastar and Dharwar crustal provinces together constitute the South Indian Block (SIB) and the Aravalli-Bundelkhand crustal province constitutes the North Indian Block (NIB). Disposition of some of the Late Archaean to Palaeoproterozoic litho-units has been shown. Interested readers may examine Eriksson et al. (1999) and Mazumder et al. (2000) for an overview of Late Archaean to Palaeoproterozoic Indian volcanosedimentary successions. (b) Generalised geological map of the Singhbhum crustal province showing major Proterozoic litho-units (modified after Gupta et al., 1980; Sengupta et al., 2000). The Ongarbira volcano-sedimentary succession closely resembles the Dalma-Chandil succession. According to Mukhopadhaya et al. (1990) both the Ongarbira and Dalma volcanic rocks occupy comparable structural horizons and continuity between them is lost because of attenuation and faulting on the fold limb. (c) Revised Proterozoic stratigraphic succession of the Singhbhum crustal province. Poor sedimentological data and age constraints are the major impediments to place the Gangpur, Kolhan, Ongarbira, Simlipal and Jaggannathpur supracrustal rocks in this stratigraphic succession (see Section 3.1 for details); age data after Sengupta et al. (2000), Sengupta and Mukhopadhaya (2000) and Roy et al. (2002a,b).

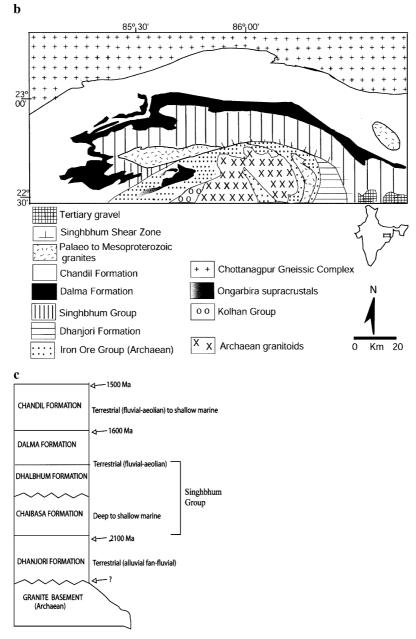


Fig. 1 (continued).

Ghosh and Sengupta, 1987; Saha, 1994; Sengupta and Mukhopadhaya, 2000; Joy and Saha, 2000) developed close to the contact of the oldest Proterozoic supracrustal (Dhanjori) belt with the Archaean nucleus. Small linear granitic bodies (Arkasani granophyre and Soda granite) are present along the SSZ (cf. Saha, 1994). The Rb–Sr whole rock age of about 1600 Ma obtained from these granites is inferred to reflect the age of metamorphism of the sediments and of thrusting along the SSZ (cf. Krishna Rao et al., 1979; Sarkar et al., 1986; Sengupta and Mukhopadhaya, 2000; Mazumder and Sarkar, 2004). Contrary to

the earlier interpretation (Sarkar and Saha, 1962; Saha, 1994), it has been established that the SSZ does not mark the interface between the Singhbhum Archaean nucleus and Proterozoic NSFB (cf. Blackburn and Srivastava, 1994; Gupta and Basu, 2000). The Dalma volcanic rocks and the Chandil metavolcanic and volcaniclastic rocks to its north were extruded and were metamorphosed contemporaneously soon after ca. 1600 Ma (cf. Acharyya, 2003a,b). Recent studies establish that the Singhbhum Group of rocks (the Chaibasa and Dhalbhum Formations, Sarkar and Saha, 1962; Fig. 1c) and the Dhanjoris suffered a prominent metamorphism around 1600 Ma (Acharyya, 2003b).

### 3. Proterozoic supracrustals of the Singhbhum crustal province

#### 3.1. Stratigraphic status

The Archaean protocontinental nucleus in the Singhbhum crustal province is girded by an elongated and arcuate belt of sedimentary and volcanic rocks, deformed and metamorphosed to greenschist (locally amphibolite) facies (Naha, 1965; Saha, 1994), and belonging to the Palaeo- to Mesoproterozoic era (Figs. 1b and 2; Sarkar and Saha, 1962; Sarkar et al., 1992; Sengupta and Mukhopadhaya, 2000; Acharyya, 2003a,b). This belt records a wide array of sedimentary and volcanic successions attributed to varying sea level, continental freeboard, palaeogeography, and tectonic regime (Eriksson et al., 1999; Mazumder et al., 2000; Mazumder, 2003). The lower part of this volcano-sedimentary belt unconformably overlies the Archaean nucleus (Singhbhum Granite) and it is entirely siliciclastic and incorporates ultramaficmafic-felsic volcanics and volcaniclastic rocks (Dhanjori Formation, whose minimum age is ~2001 Ma, Roy et al., 2002a; Figs. 2 and 3; age data from the lower member of the Dhanjori Formation is not yet available). This lower volcano-sedimentary Dhan jori succession is conformably overlain by the psammopelitic and pelitic rocks of the Singhbhum Group (Sarkar and Deb, 1971; Mukhopadhaya, 1976; Mazumder et al., 2000; Mazumder, 2003; Fig. 1c). The Singhbhum Group (Sarkar and Saha, 1962) is two-tiered and is made of the lower Chaibasa and the

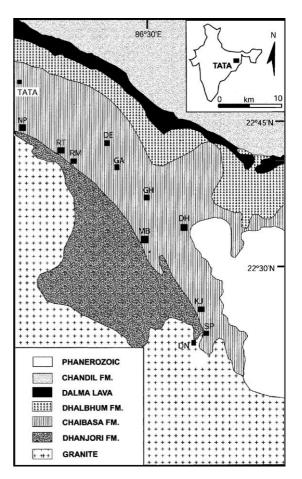


Fig. 2. Simplified geological map showing the disposition of the type Dhanjori basin and the stratigraphic relationships between the Singhbhum Group of rocks and the bounding formations (modified after Saha, 1994); study locations: NP—Narwa Pahar, RT—Rukmini Temple (Jadugoda), RM—Rakha Mines, DE—Deoli, GA—Galudih, MB—Mosaboni, GH—Ghatshila, DH—Dhalbhumgarh, KJ—Khejurdari, SP—Singpura, DN—Dongadaha.

upper Dhalbhum Formations, separated by an unconformity (Fig.1b, c; cf. Eriksson et al., 1999; Mazumder et al., 2000). The Chaibasa Formation rests directly on the Archaean granitic basement at the southeastern corner of the study area and on the Dhanjori Formation elsewhere (Fig. 2).

The Dalmas are a dominantly volcanic and volcaniclastic succession with quartzites and phyllites as sedimentary interbeds (Yellur, 1977; Bhattacharya and Dasgupta, 1979; Gupta et al., 1980, 1982; Chakraborti, 1980; Chakraborti and Bose, 1985; Bose et al., 1989; Singh, 1997, 1998). Gupta et al. (1980;

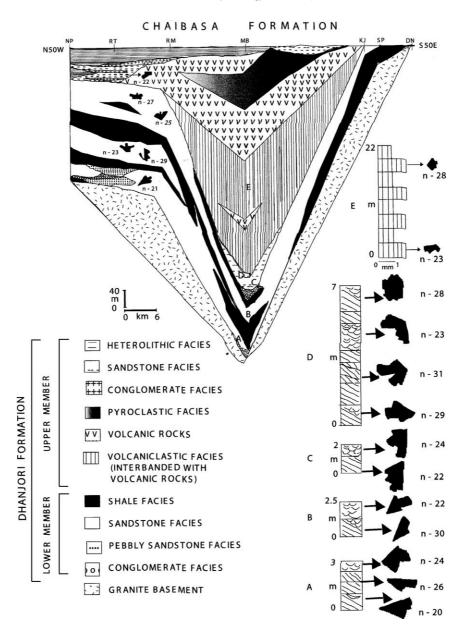


Fig. 3. Panel diagram showing lateral and vertical lithofacies transitions during Dhanjori sedimentation. Spatial and temporal changes in palaeocurrent directions have been shown (after Mazumder and Sarkar, 2004).

see also Gupta et al., 1982) subdivided the Dalma Group into the Lower and Upper Dalma Formations. These authors clearly stated that their "Lower Dalma was included earlier in the Iron Ore stage (Dunn, 1929; Dunn and Dey, 1942) and later in the Dhalbhum Formation (Sarkar and Saha, 1962)" (see Gupta et al., 1980, pp. 211–213 and their Fig. 2). The chloritic and tremolitic schists in the Lower Dalma Formation were considered as sheared epidiorite, and the major mafic and ultramafic bodies within the Lower Dalma were grouped together with the Upper Dalma metabasalts and designated as Dalma trap by earlier workers (see Gupta et al., 1980, p. 211; cf. Dunn and Dey, 1942; Sarkar and Saha, 1962). Singh (1998) suggested that the Dalma Group is made up of mafic to acidic pyroclastic deposits in the lower part and ultramaficmafic lava flows in the upper part. He also assigned a separate stratigraphic status of formation to the upper Dalma lava flows (Singh, 1998, p. 388). The present author favours a two fold lithostratigraphic subdivision of the entire Dhalbhum-Dalma volcano-sedimentary assemblage with a lower Dhalbhum Formation and an upper Dalma Formation (Fig. 1c). The Dalma lava thus conformably overlies the Dhalbhum Formation (cf. Bhattacharya and Bhattacharyya, 1970; Gupta et al., 1980; Mazumder, 2003) and represents concordant volcanic outpouring without any significant break in sedimentation (cf. Bhattacharya and Bhattacharyya, 1970). The precise age of the Dalma volcanic rocks is unknown. An Rb-Sr whole rock isochron of the gabbro-pyroxenite intrusives into the Dalma volcanic rocks yields an age of 1619±38 Ma (Roy et al., 2002b). Based on very similar trace element and rare earth element characteristics of these intrusives and the Dalma mafic volcanic rocks, both are inferred to be comagmatic (Acharyya, 2003b, p. 18). It has been proposed that the Dalma volcanic rocks were metamorphosed and intruded by comagmatic gabbro-pyroxenite rocks around 1600 Ma (Acharyya, 2003a,b).

The metasedimentary and metavolcanic package sandwiched between the Dalma volcanic belt to the south and the Chottanagpur Gneissic complex to the north is made up of metapelites, intercalated with lenses of quartzites, metabasic, volcaniclastic and minor carbonate rocks (Bhattacharya, 1992; Bose, 1994, his Fig. 1, sub-basin II association; Ray et al., 1996). Earlier workers considered them as part of the Singhbhum Group of rocks (Dunn, 1929; Sarkar and Saha, 1962; Saha, 1994; Sarkar, 1995). Geological and geophysical investigations of Bhattacharya and Bhattacharyya (1970), however, clearly show that the metasedimentary package lying north of the Dalma volcanic belt is younger than the Dalma volcanic rocks. This post-Dalma belt of metasedimentary and metavolcanic rocks is termed the Chandil Formation by Ray et al. (1996; cf.Acharyya, 2003b). An Rb-Sr age of  $1487 \pm 34$  Ma has been determined recently from the acid tuffs of the Chandil Formation (cf. Sengupta et al., 2000; Sengupta and Mukhopadhaya, 2000). In spite of the metamorphic overprints, it is argued to be the age of eruption/consolidation of the

acid volcanics (cf. Sengupta et al., 2000; Sengupta and Mukhopadhaya, 2000); however, Acharyya (2003b) finds that this age is most likely that of a metamorphic event. The oval cluster of granite exposures comprising the Kuilapal Granite (cf. Ghosh, 1963; Saha, 1994) exposed within the Chandil supracrustals has yielded an Rb-Sr whole rock isochron age of 1638±38 Ma (Sengupta et al., 1994), which, according to Acharyya (2003b), fixes the upper age limit of the Chandil volcanic rocks. A continuous history of deposition and normal superposition of the litho-units across this metasedimentary pile (Chandil Formation, Ray et al., 1996) has been inferred from the preserved sedimentary structures (Bhattacharya, 1992; author's own unpublished data). Thus, the Chandil Formation is of Mesoproterozoic age.

Krishnan (1937) defined the Gangpur Series as a group of calcareous psammopelitic and manganiferous metasediments exposed further west of the structural closure of the Dalma rocks (Acharyya, 2003b, his Fig. 3). Sedimentological descriptions of the Gangpur rocks are very poor and their stratigraphic status and deformation history is not well established (cf. Dunn and Dey, 1942; Banerjee, 1967; Chaudhuri and Pal, 1983; Ramachandran and Raju, 1982; Pandey et al., 1998; Naik, 2001; Acharyya, 2003b). A model Pb age of ~1.66 Ga (Viswakarma and Ulabhaje, 1991) determined from the associated ore deposits (galena) has been interpreted as that of the syngenetic evolution of the ore and broadly representative of the age of Gangpur sedimentation (Acharyya, 2003b).

Supracrustals of tentative Proterozoic age occur south of the SSZ as well (Fig. 1b). These include Ongarbira metasedimentary and metavolcanic rocks (Gupta et al., 1981; Mukhopadhaya and Dutta, 1983; Mukhopadhaya et al., 1990; Blackburn and Srivastava, 1994; Singh, 1998; Acharyya, 2003b; Fig. 1b), the Kolhan Group (Ghosh and Chatterjee, 1994; Saha, 1994; Singh, 1998; Mukhopadhaya, 2001; Fig. 1b), Simlipal metavolcanic rocks (Sarkar and Saha, 1962; Saha, 1994; not shown in Fig. 1b), and Jagannathpur mafic lava (Sarkar and Saha, 1962; Banerjee, 1982; Saha, 1994; not shown in Fig. 1b). The Ongarbira volcano-sedimentary succession rests unconformably on a basement topographic low between the Chakradharpur Granite and Singhbhum Granite (Blackburn and Srivastava, 1994; Acharyya, 2003b). Mafic (tholeiitic basalts)-ultramafic (pyroxenite) volcanic rocks, felsic volcaniclastics (tuffaceous metasediments) and low-grade pelites constitute the Ongarbira volcano-sedimentary succession (Gupta et al., 1981; Mukhopadhaya et al., 1990; Blackburn and Srivastava, 1994; Chattopadhaya and Ray, 1997; Acharyya, 2003b). The entire Ongarbira volcano-sedimentary succession closely resembles the Dalma-Chandil succession and it has been claimed that both the Ongarbira and Dalma volcanic rocks occupy comparable structural horizons, and that continuity between them is lost because of attenuation and faulting on the fold limb (cf. Mukhopadhaya et al., 1990; see also Acharyya, 2003b, pp. 22-23). The Kolhans (basal conglomerate-sandstone assemblage overlain by phyllitic shale and impersistent limestone) are almost undeformed and unmetamorphosed and unconformably overlie the Singhbhum Granite and the IOG (cf. Saha, 1994; Mukhopadhaya, 2001). The Simlipal and Jagannathpur volcano-sedimentary successions have been correlated with the Proterozoic Dhanjori volcano-sedimentary succession solely based on lithostratigraphy (cf. Sarkar and Saha, 1962; Sarkar and Saha, 1977; Goodwin, 1996, p. 338). Sedimentological and sequence stratigraphic analysis is essential to resolve the controversy regarding the depositional and tectonic setting of these Proterozoic litho-units (cf. Blackburn and Srivastava, 1994; Sarkar, 1996; Gupta and Basu, 2000; Mazumder et al., 2000; Acharyya, 2003b).

#### 3.2. Sedimentology of the Proterozoic litho-units

#### 3.2.1. Dhanjori Formation

The 2.1 Ga (Roy et al., 2002a) Dhanjori Formation comprises siliciclastic sedimentary rocks interlayered with ultramafic to mafic (felsic at places) volcanic and volcaniclastic rocks, deformed and metamorphosed to greenschist facies (Dunn and Dey, 1942; Iyenger and Alwar, 1965; Sarkar, 1984; Gupta et al., 1985; Basu, 1985; Saha, 1994; Singh, 1998). The Dhanjori Formation is made up of two members: phyllites, quartzites and thin conglomerate comprise the lower member, whereas volcanic and volcaniclastic rocks along with some quartzites and phyllites are important components of the upper member (Fig. 3; Gupta et al., 1985; Mazumder, 2002; Mazumder and Sarkar, 2004). There is considerable change in the dip of beds ( $\sim$ 35° to  $\sim$ 60°) between the two members, with higher dips recorded by the upper member. The lower member is overall fining-upward, having conglomerates at its base. The upper member is the volcano-sedimentary segment of the Dhanjori Formation (Mazumder and Sarkar, 2004).

The sandstone bodies appear as broadly lenticular with widely variable thickness, ranging up to 30 m. The sandstones are, generally, medium- to coarsegrained, even locally granule-rich, and are poorly sorted; they have a matrix content around 10–12% but sometimes the matrix content becomes >15% (Fig. 4a, b). Grains, where they retain their primary boundaries, appear subangular to subrounded. Quartz is the most dominant mineral (more than 50% by volume). In




Fig. 4. Photomicrographs of Dhanjori sandstone near Rukmini Temple: (a) poorly sorted and texturally immature Dhanjori sandstone. Note the dominance of angular quartz and rock fragments (under crossed polars; bar length 0.2 mm). (b) Coarse-grained, feldspar-rich Dhanjori sandstone (under crossed polars; bar length 0.2 mm).


addition, there are feldspars, both potassic and calcic, and lithic fragments occur in fair proportion. Plagioclase feldspars are often altered to an assemblage of clay and micaceous (sericite) minerals (Fig. 4b). The lithic components are mostly represented by quartzite, granitic and basic volcanic rock fragments. Granitic rock fragments, always rare, remain confined to the basal sandstones of the Lower Member (Mazumder, 2002). The proportion of volcanic rock fragments, however, is much higher in sandstones of the Upper Member. The coarser sandstone beds of the Upper Member also contain siltstone and shale fragments, albeit in very low frequency. Sandstone compositions vary from arkose to feldspathic arenite to lithic arenite/wacke, depending on relative proportion and dominant species of feldspar (cf. Pettijohn, 1975; Bose, 1994; Mazumder and Sarkar, 2004; Mazumder, 2004a). Recently, Mazumder and Sarkar (2004) presented a detailed account of the facies analysis and the mode of Dhanjori sequence building.

Poor sediment sorting, compositional immaturity, lenticular body geometry and section-wide unimodal palaeocurrent pattern suggest that the Dhanjori sandstones are fluvial deposits (cf. Miall, 1996; Eriksson et al., 1998; Mazumder and Sarkar, 2004; Mazumder, 2004a). The palaeoslope was broadly to the north (Mazumder, 2002). The conglomerates form localized patches at the base of the two members (Fig. 5a). The conglomeratic assemblage at the base of the Lower member appears to belong to alluvial fans (cf. Blair and McPherson, 1994; Mazumder and Sarkar, 2004). The conglomerates are, however, not the sole constituents of the inferred fan deposits because the finer facies (sandstones) occur between the conglomerates as well (Fig. 5b). The conglomerates formed as mass flow as well as traction current deposits within and without channels (Mazumder and Sarkar, 2004). The conglomeratesandstone assemblage at the base of the lower member thus represents the distal fringe of an alluvial fan deposit (cf. Blair and McPherson, 1994). The Upper Member does not include any sheet flood and sieve deposits and is constituted merely by channel and mass flow deposits. This clearly suggests steepening of the depositional surface and the increase in dip of beds from the Lower to the Upper Member corroborates this interpretation. Interestingly, sedimentary clasts are present only in

Fig. 5. (a) Clast-supported Dhanjori conglomerate (coin diameter 2.5 cm) near Rakha Mines. Pebbles are flattened as a consequence of post-depositional deformation. (b) Cross-stratified Dhanjori sandstone (hammer length 42 cm) near Barunia.

the conglomerate assemblages at the base of the Upper Member (Mazumder, 2002; Mazumder and Sarkar, 2004).

The Dhanjori volcanic rocks include ultramafic to mafic (Gupta et al., 1985; Gupta and Basu, 1991, 2000) and rarely acidic lava flows and are mostly confined to the Upper Member (cf. Singh, 1998, p. 385). Gupta et al. (1985) and Gupta and Basu (2000) suspected that part of the phyllites/schists in the basal part of the Dhanjori succession possibly represents felsic tuff/ash beds (Gupta and Basu, 2000, p. 199), but they have not provided any photomicrograph. The MgO content of the ultramafic rocks varies from 25% to 13% (cf. Gupta et al., 1985). The ultramafic rocks have a komatiitic affinity, both in terms of chemistry and texture (microspinifex texture, see Gupta et al., 1980, their Fig. 5; Gupta et al., 1985; Gupta and Basu, 2000). These rocks are now largely composed of actinolite, hornblende, relict pyroxene, olivine along with epidote and chlorite (Fig. 6). On the contrary, the



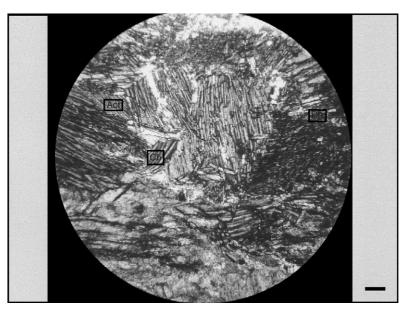


Fig. 6. Photomicrograph of the Dhanjori volcanic rock; note the presence of actinolite, hornblende and chlorite (under crossed polars, bar length 0.1 mm).

volcanic rocks constituting the upper part of the Upper Member are mostly basaltic in composition. They are fine- to coarse-grained, vesicular, amygdaloidal, and rarely pillowed. Associated with these volcanic rocks are thick volcaniclastic and pyroclastic rocks (cf. Fisher and Schminke, 1984). The volcaniclastic facies is generally cross-stratified. Close correspondence between its cross-strata orientation and the fluvial palaeocurrents inferred from the associated sandstones strongly supports reworking of volcanic materials (Mazumder, 2002; Mazumder and Sarkar, 2004). The terrestrial depositional setting of the pyroclastic facies is constrained by the bounding sandstone-siltstone and volcaniclastic lithofacies of fluvial origin (cf. Cas and Wright, 1987, p. 270; Fritz and Howells, 1991; Mueller et al., 2000; Mazumder and Sarkar, 2004).

#### 3.2.2. Chaibasa Formation

The 6 to 8 km thick siliciclastic Chaibasa Formation rests directly on the granitic basement at the southeastern corner of the study area and on the Dhanjori Formation elsewhere (Fig. 2; Bose et al., 1997). Lithologically it is characterized by the interbedding of sandstones, shales and a heterolithic (very fine sandstone/siltstone–mudstone) facies in different scales (Fig. 7a, b) with minor mafic volcanic rocks. Its lower surface is demarcated by a thin (one or two pebbles thick) conglomerate made up, predominantly, of rounded vein quartz pebbles (Bose et al., 1997, p. 78; Fig. 8a). It is around 14 cm thick with pebbles of average diameter 13 cm, and is reduced to 3 cm thickness with pebbles of 1 cm diameter 2 km away from the southeastern extremity. The conglomerate is clast-supported, the interstitial spaces being filled by sand-sized matrix (Fig. 8a). The Chaibasa sandstone is very fine- to fine-grained, generally well sorted, compositionally as well as texturally mature, and is interbedded with the heterolithic and shale facies. The sandstone facies units are 5 to 40 m thick (average thickness 20 m). Beds constituting the sandstone facies units are up to 2.5 m thick, and lenticular or wedgeshaped (Bose et al., 1997, their Table 2). The majority of the sandstone beds are pervasively tabular crossstratified (Fig. 8b) with spectacular intraset cyclic variation in stratification style (Bose et al., 1997; Sarkar et al., 1999; Mazumder, 2000). Others are partly or completely massive or graded, and a few beds are planar laminated. Locally the sandstone bed surfaces preserve wave ripples (Mazumder, 1999). Bose et al. (1997) presented a detailed account of the facies characteristics and the mode of Chaibasa sequence building.

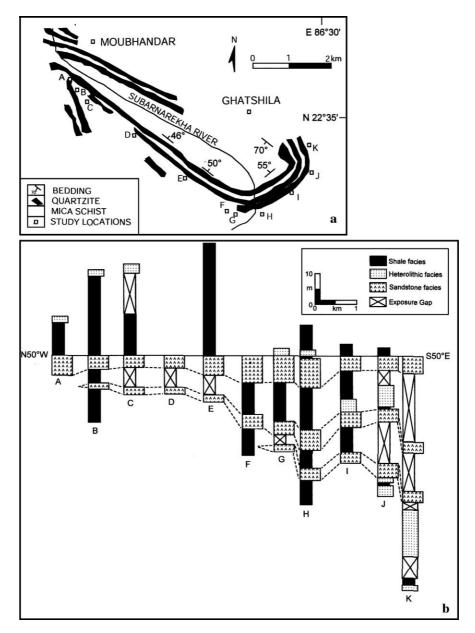


Fig. 7. (a) Geological map showing litho-units (Chaibasa Formation) in and around Ghatshila (modified after Naha, 1965). (b) Panel diagram showing lateral and vertical lithofacies transitions of the Chaibasa sedimentation; study locations are marked in (a) (modified after Bose et al., 1997).

Fine grain-size, good sorting, mineralogical as well as textural maturity, local bipolar-bimodal sediment dispersal pattern, and characteristic rhythmicity in the cross-stratification foreset thickness variation (thick-thin alternation, De Boer et al., 1989; Fig. 9a, b) are indicative of the tidal origin of the Chaibasa sandstones (Bose et al., 1997; cf. Eriksson et al., 1998; Eriksson and Simpson, 2004). The palaeoslope was broadly to the north (Bose et al., 1997). Presence of wave ripples implies sand deposition above the wave base (cf. Mazumder, 1998, 1999). The invariable presence of a double mud drape (Fig.




Fig. 8. (a) A clast-supported sheet conglomerate occurring along the contact of the Singhbhum Granite (SG) and the cross-bedded Chaibasa sandstone (CS) (matchstick length 4.2 cm; southwest of Singpura, Fig. 2). Bose et al. (1997) interpreted this sheet conglomerate as a transgressive lag deposit. (b) Fine-grained, cross-stratified Chaibasa sandstone near Harindungri, Ghatshila, with characteristic thick-thin alternation in foreset laminae thickness; note also double mud drape (after Bose et al., 1997; pen length 12 cm). (c) Hummocky-cross-stratification within the Chaibasa heterolithic facies (after Bose et al., 1997; matchstick length 4.2 cm) near Harindungri, Ghatshila.

8b) further indicates that the sandstones formed in a subtidal setting (cf. Visser, 1980; Eriksson and Simpson, 2000). Characteristic thick-thin alternation

in sandstone foreset thickness reveals the dominantly semidiurnal nature of the palaeotidal system (cf. Williams, 1989, 2000; De Boer et al., 1989; Bose et al., 1997; Mazumder, 2002). Laminae counting (Fig. 9a) in combination with spectral analysis of foreset thickness data (Fig. 9b) further indicate that there were about 32 lunar days in a synodic (full Moon to full Moon) month (Mazumder, 2004b; Mazumder and Arima, 2005). The heterolithic facies contain profuse wave generated structures including hummocky cross-stratification (Fig. 8c) and numerous slides and slumps implying deposition on a relatively steeper slope in a setting between the fair-weather and storm wave base. The shale facies formed in a deeper offshore setting below the storm wave base (Bose et al., 1997; Mazumder, 2002). Alternatively, Bhattacharya (1991) and Bhattacharya and Bandyopadhaya (1998) proposed that the shale facies formed in an intertidal setting. The sheet conglomerate occurring at the base of the Chaibasa Formation represents a transgressive lag deposit (Bose et al., 1997; cf. Cattaneo and Steel, 2003).

#### 3.2.3. Dhalbhum Formation

The 2 to 4 km thick Dhalbhum Formation (Fig. 2) unconformably overlies the Chaibasa Formation (Fig. 1c; cf. Eriksson et al., 1999; Mazumder et al., 2000). Lithologically, the Dhalbhums are represented by a thick pile of alternating phyllites and quartzites, and ferruginous shale, towards the base of the unit. Mafic/ ultramafic intrusive bodies (peridotites and serpentinites) occur widely within this basal sedimentary sequence (Gupta et al., 1980). The upper parts of the Dhalbhum Formation are characterized by extensive development of tuffaceous rocks (Gupta et al., 1980, 1982). The Dhalbhum Formation also contains a number of thin lava flows of variable petrochemical types (tholeiites, feldspathoidal basalts, and basaltic komatiites), interlayered with the sediments and tuffaceous members (Gupta et al., 1980, p. 217).

Sarkar and Saha (1962; see also Sarkar, 1995) determined the boundary between the Chaibasa and Dhalbhum Formations on the basis of combined LANDSAT imagery and field data, although they could not correlate the boundary with any structural discontinuity in the field (see also Naha, 1965, pp. 45–46). A drastic change in terms of texture and primary structures of sandstones as well as in palae-

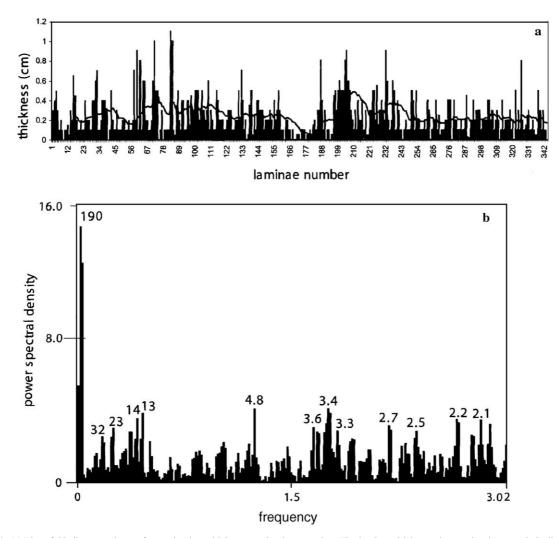


Fig. 9. (a) Plot of Chaibasa sandstone foreset laminae thickness vs. laminae number. The laminae thickness data set has been statistically tested following the methodology of De Boer et al. (1989), revealing a significant semidiurnal signal with 27–30 laminae per neap-spring cycle (Poppe L. De Boer, personal communication, 2003). (b) Fast Fourier Transformation (FFT) of the Chaibasa tidal rhythmite data (shown in (a)) following the methodology of Archer et al. (1991); spectral periods of 32, and around 2 laminae/cycle strongly corroborate the inferred semidiurnal nature of the Chaibasa palaeotidal system. For details see Mazumder (2004b).

ocurrent direction has, however, been used to differentiate the Dhalbhum Formation from the underlying Chaibasa Formation (cf. Naha and Ghosh, 1960; Mazumder et al., 2000; Mazumder, 2002, 2003).

Unlike the Chaibasa sandstones, the Dhalbhum sandstones are medium- to coarse-grained, poorly sorted and feldspar-rich (Fig. 10a). Compositionally they are subarkoses to arkoses, containing a high proportion of quartz and alkali feldspar with some plagioclase feldspar (Fig. 10a). Rock fragments are generally rare. The sandstone units are made up of a number of fining-upward cycles. The sandstone bed geometry is irregularly wedge-shaped although lenticular beds are not uncommon. In places, sinuouscrested linguoid bedforms are well preserved on the bedding planes. The sandstones are either planarlaminated, tabular and/or trough cross-stratified, or massive (Fig. 10b,c). Downcurrent transition from dune to upper-stage plane beds is common (Fig. 10d). Massive sandstone beds are often amalgamated. They

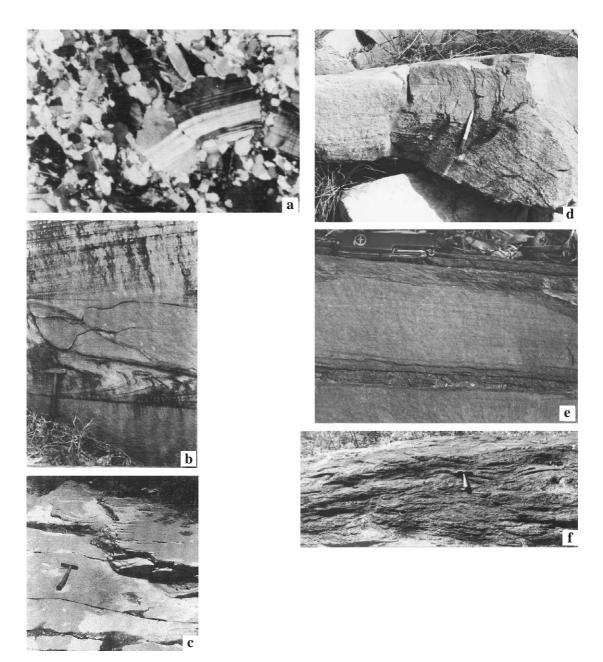


Fig. 10. (a) Photomicrograph (under crossed polars) of coarse-grained, texturally as well as compositionally immature Dhalbhum sandstone; note the presence of alkali feldspar and plagioclase (bar length 0.2 mm). (b) Large-scale (hammer length 42 cm) planar cross-bedded Dhalbhum sandstone; note that emplacement of massive sandstone bed results in penecontemporaneous overturning of the underlying foreset planes. (c) Trough cross-bedded Dhalbhum sandstone (hammer length 42 cm). (d) Dune to upper stage plane bed transition within the Dhalbhum sandstone (pen length 14 cm). (e) Translatent strata within fine-grained Dhalbhum sandstone (knife length 10 cm). (f) Massive Dhalbhum shale (hammer length 42 cm).

often occur on top of large-scale tabular crossstratified sandstones and the underlying cross-beds are frequently overturned (Fig. 10b; cf. Allen and Banks, 1972). Palaeocurrent directions are broadly southward and unimodal (cf. Naha and Ghosh, 1960; author's own unpublished data). In the Duarshini-Asanpani sector (south of the Dalma volcanic belt on the Galudih-Kunchia road; not shown in Fig. 2), there occur some fine-grained, well-sorted sandstones (see Simpson et al., 2004, their Figs. 7.6–2b, c) bearing very low-angle stratification (Fig. 10e). Unlike the Chaibasa shale, the Dhalbhum shales (Fig. 10f) are chlorite- and/or amphibole (tremolite-actinolite series)-rich and are generally devoid of primary structures, except for uncommon thin (up to 3 cm) plane or ripple laminated fine sandstone interbeds. The highmagnesian vitric tuffs constituting the upper part of the Dhalbhum Formation are now represented by tremolitic schists characterized by a partially devitrified glassy matrix (Gupta et al., 1980, 1982). The tuffaceous pile also contains mafic to ultramafic concordant volcano-plutonic igneous bodies (Gupta et al., 1980, p. 213).

Compositional immaturity, coarser grain size, poor sorting, fining-upward cycles, coupled with a unimodal palaeocurrent pattern suggest that the Dhalbhum sandstones are of fluvial origin (Eriksson et al., 1998, 1999; Mazumder et al., 2000; Mazumder, 2003). Frequent overturning of the cross-strata possibly took place as a consequence of variable discharge, suggesting thereby a braided character for the fluvial depositional system (cf. Miall, 1977, 1996; Collinson and Thompson, 1989; Collinson, 1996). In close association with the sandstones of inferred fluvial origin, the Dhalbhum shale was likely a flood-plain deposit. Very low angle stratification (Fig. 10e), preserved within relatively fine-grained well-sorted sandstones on top of coarse-grained sandstones, can be compared to translatent strata (cf. Kocurek, 1996), implying possible aeolian reworking of fluvial sediments (Eriksson et al., 1999; Mazumder et al., 2000; Mazumder, 2003; Simpson et al., 2004, their Figs. 7.6–2b. c). The Dhalbhum sedimentation therefore took place entirely in a terrestrial depositional regime (Mazumder, 2003); the broadly southward-orientated palaeocurrents indicate a palaeoslope towards the south (cf. Naha and Ghosh, 1960; Bose, 1994, p. 336).

The high-magnesian vitric tuff along with its comagmatic intrusives show quench textures and have chemistry closely comparable to the peridotiticpyroxenitic komatiites of Archaean greenstone belts (Gupta et al., 1980, their Table 1 and Fig. 12). Gupta et al (1980, p. 225) interpreted these vitric tuffs and related intrusives as Proterozoic komatiitic magma. The mafic–ultramafic volcanism took place in an entirely terrestrial setting as is evident from the interbedded sedimentary rocks (Eriksson et al., 1999; Mazumder et al., 2000; Mazumder, 2003).

#### 3.2.4. Dalma Formation

The Dalma Formation conformably overlies the Dhalbhum Formation and is represented by a thick sequence of mafic-ultramafic volcanic rocks with lenses of basic agglomerates (Gupta et al., 1980; Chakraborti, 1980; Chakraborti and Bose, 1985; Bose, 1994; Singh, 1997, 1998; Sengupta et al., 2000). Pillow structures are common within the basalts along lower stratigraphic levels. The basalts are massive, highly compact, vesicular (Fig. 11a) and metamorphosed to greenschist facies. Petrographically, these metabasalts exhibit fine- to mediumgrained, subophitic to intergranular or intersertal textures and are composed of actinolite, chlorite, epidote, clinozoisite and plagioclase, with subordinate amounts of quartz and hornblende (Gupta et al., 1980; Chakraborti and Bose, 1985). The agglomerates are coarse-grained, characterized by angular basaltic fragments embedded in a lava matrix (Fig. 11b; cf. Bhattacharya and Dasgupta, 1979) and exhibit interlayering with the basalts (Gupta et al., 1980). In places, the volcaniclastic rocks exhibit planar crossstratification (Fig. 11c; see also Gupta et al., 1982).

Earlier Dunn and Dey (1942) and De (1964) proposed a continental origin for the Dalma mafic volcanic rocks. Naha and Ghosh (1960) however, postulated an island arc environment for the Dalma basaltic volcanism. Gupta et al. (1980) proposed that distension of the protocontinental crust led to the formation of the Proterozoic Chaibasa basin, and that rising geotherms associated with more or less complete mantle melting produced the Dalma ultramafic–mafic volcanic rocks (see also Mukhopadhaya, 1984, 1994). Bose et al. (1989) and Bose (1994) suggested that the Dalma basalts are significantly depleted in incompatible elements (particularly LREE), compara-




Fig. 11. (a) Vesicular Dalma basalt (pen length 14 cm). (b) Dalma volcaniclastic rock with embedded angular basaltic fragments (pen length 13 cm). (c) Planar cross-stratification within the Dalma volcaniclastic rocks (pen length 13 cm).

ble to MORB, and thus are a close chemical analogue of basalts formed in a back-arc basin. Bose (1994, p. 329) questioned the validity of the ensialic evolutionary models of Dalma volcanism and its genetic relationship to mantle plume upwelling as proposed by Gupta et al. (1980) and Mukhopadhaya (1984), on the grounds that convincing sedimentary history, supporting geochemical evidence and magmatic characterization are lacking. Acharyya (2003b) suggested that an asymmetric distribution of the volcanic rocks, with the development of the acidic volcanic rock-dominated Chandil belt to the north of the Dalma volcanic belt, as well as the absence of 1600-1500 Ma old charnockites in the southern parts of the CGC belt flanking the Dalma volcanics, does not support the postulate of Roy et al. (2002b) that the Dalma volcanic rocks represent Mid-Proterozoic (~1600 Ma) global plume-related thermal uplift. Roy et al. (2002b, p. 144), however, clearly stated that the positive  $\Delta Nb$  values of most of the magmatic units of the Dalma volcanic belt are indicative of their mantle plume origin. These authors (see also Roy, 1998) also proposed that a thick envelope of hot N-MORB-like upper mantle and entrained heterogeneity at the plume head possibly gave rise to depleted MORB-like REE and isotopic imprints with some LILE enrichment (Roy et al., 2002b, p. 144). Interestingly, the underlying Dhalbhum Formation represents entirely terrestrial (fluvial-aeolian) deposits (Mazumder et al., 2000; Mazumder, 2003; Simpson et al., 2004; see Section 3.2.3). Singh (1997) reported peraluminous rhyolitic to dacitic tuffs from the Chandil Formation that conformably overlies the Dalma Formation (cf. Bhattacharya and Bhattacharyya, 1970; Mazumder, 2003) and proposed an aeolian origin for these tuffs (Singh, 1997; 1998, p. 390). Pillow structures indicate quiescent subaerial flows locally entering streams or fluvial channels (cf. Dillard et al., 1999). The Dalma volcano-sedimentary assemblage is thus bounded by entirely terrestrial deposits that, in turn, support its development in a mantle plume activated intercontinental rift setting (cf. Gupta et al., 1982; Mukhopadhaya, 1990, 1994; Eriksson et al., 1999; Mazumder et al., 2000; Roy et al., 2002b; Mazumder, 2003; elaborated below).

#### 3.2.5. Chandil Formation

The metasedimentary and metavolcanic rocks lying between the Dalma volcanic belt and the CGC (Fig. 1b) are of Mesoproterozoic age (~1500 Ma, Rb–Sr whole rock isochron age; see Sengupta et al., 2000; Sengupta and Mukhopadhaya, 2000) and include quartzites, mica schists, carbonaceous phyllite, weakly metamorphosed acidic volcanic and volcaniclastic rocks (including vitric and lithic tuffs), and amphibolites (Bhattacharya, 1992; Bose, 1994; Ray et al., 1996; Singh, 1997, 1998; Sengupta et al., 2000; Acharyya, 2003b). The different litho-units occur as east–west trending bands without any stratigraphic inversion. This volcano-sedimentary succession is markedly different from the Late Palaeoproterozoic Singhbhum Group (cf. Dunn and Dey, 1942; Bose, 1994; Ray et al., 1996; Sengupta et al., 2000; Gupta and Basu, 2000). Ray et al. (1996) assigned the status of formation to these rocks and included them within the Chandil Formation.

The sandstones appear broadly lenticular with variable thickness ranging up to 20 m and are medium- to coarse-grained, poorly sorted and compositionally and texturally immature. Matrix content is variable, typically around 10% but sometimes >15%. Planar or broadly undulating master erosion surfaces (MES) occur at various stratigraphic levels within the sandstones. Between any two MES's the sandstone segments fine upwards (see also Singh, 1998). The sandstones are generally trough crossstratified (Fig. 12a) and interbanded with shales (schist). In places, large channel-fills are well preserved (Fig. 12b). Palaeocurrent trend is unimodal and northward (author's own unpublished data). However, sandstones occurring close to the CGC in and around Barabazar (23°03'N:86°21'E) are fine-grained, texturally mature and bear large scale tabular crossstratification (maximum set thickness 1 m) with characteristic double mud drape (cf. Visser, 1980; Bose et al., 1997; Fig. 13). Thin cross-laminations, and flaser-wavy-lenticular bedding are well preserved in psammopelitic rhythmites around Lawa (23°01'N: 86°00'E) (Gupta and Basu, 2000, p. 205). The shale facies is generally devoid of primary structures except for cm-thick planar and/or ripple laminated finegrained sandstone interbands.

The banded tuffaceous rocks (Fig. 14a) constitute a significant portion of the Chandil Formation. The banding is defined by subtle colour variations and also by differential weathering characteristics implying thereby presence of compositional variation between bands (cf. Sengupta et al., 2000, pp. 44–45; see also Ray et al., 1996, their Fig. 2). The tuffaceous rocks are porphyritic in nature with essentially quartzo-feld-spathic fine-grained groundmass. The phenocrysts are made up of equidimensional biotite and quartz and rarely euhedral garnet (Singh, 1997; Ray et al., 1996, their Fig. 3; Sengupta et al., 2000). These rocks

a

Fig. 12. (a) Cross-bedded Chandil sandstone near Bandwan. (b) Large-scale (hammer length 42 cm) trough cross-bedded Chandil sandstone, north of Chandil.



Fig. 13. Large-scale (set thickness 1 m) planar cross-bedded, finegrained shallow marine Chandil sandstone near Barabazar; note double mud drape.

characteristically show spherulites (Singh, 1997, his Fig. 4), accretionary lapilli (Ray et al., 1996, their Figs. 3–5), and pele's tears (Singh, 1997, 1998). Chemically, these tuffaceous rocks range from rhyolite to dacite and have major- and trace element composition comparable with ash flow tuffs from other parts of the world (Ray et al., 1996). These tuffaceous rocks represent an acid magmatic event contemporaneous with deposition of fine-grained clastic sediments, and their petrographic, geochemical and isotopic character indicates consolidation immediately after eruption (Sengupta et al., 2000).

Poor sediment sorting, lenticular geometry and unimodal cross-strata orientation in combination with compositional and textural immaturity suggest that the Chandil sandstones are fluvial deposits (cf. Miall, 1996; Eriksson et al., 1998 and references therein). Associated shales are therefore inferred as of floodplain origin. Singh (1997, 1998) proposed an aeolian origin for the acidic tuffs. However the sandstones occurring close to the CGC (Fig. 13) are definitely of marine origin. The presence of a double mud drape (Fig. 13) further indicates that these sandstones formed in a subtidal setting (cf. Visser, 1980; Eriksson and Simpson, 2000, 2004). Gupta (Gupta and Basu, 2000, p. 205) suggested that the psammopelitic rhythmites bearing flaser-wavy-lenticular bedding around Lawa area were formed in an intertidal to subtidal setting. The mode of the Chandil sequence building is not clearly understood at present and detailed sedimentary facies and sequence stratigraphic analysis remains to be done.

An ellipsoidal granite gneissic body, known as the Kuilapal Granite, occurs in the eastern part of the belt (Fig. 1b). Compositionally it ranges from trondhjemite through granodiorite to adamalite to granite proper (Dunn and Dey, 1942; Saha, 1994). It was originally described as a gneissic body with evidences of injection of gneissic material within the surrounding mica schist along the schistosity (Dunn and Dey, 1942). Subsequently it has been established that the gneissic rocks were formed synchronously with the later phase of deformation of surrounding metapelites (Ghosh, 1963). A number of minor intrusive bodies of alkaline affinity occur between Sushina (22°57'N:




Fig. 14. (a) Felsic Chandil volcaniclastic rocks with compositional banding (matchstick length 4.2 cm), north of Chandil. (b) Post orogenic nepheline syenite with spectacular development of albite laths, near Sushina (maximum length 12 cm; coin diameter 2.5 cm). (c) Alternate dark (biotite, alkali pyroxene and amphibole-rich) and light (albite-rich) coloured compositional banding within the nepheline syenite near Sushina.

86°37′E) and Balarampur within the Chandil Formation (cf. Bhattacharya and Chaudhuri, 1986; Bhattacharya, 1992, his Fig. 1). Compositionally they range from syenite (Fig. 14b) to alkali granite. The major mineral constituents of the Sushina syenitic rocks include albite, perthite, Fe-rich biotite, alkali pyroxene (acmite), and feldspathoids (Bhattacharya and Chaudhuri, 1986; Bhattacharya, 1992; author's unpublished data). Emplacement age of these alkaline rocks is unknown.

## 4. Sea level change, palaeogeographic shift and contemporary basin tectonics: discussion and conclusions

During the emplacement of the Singhbhum granite (Saha, 1994) the crust in the Singhbhum crustal province was ~48 km thick (Mazumder et al., 2000; see alsoBhattacharya and Shalivahan, 2002; Shalivahan and Bhattacharya, 2002; Mazumder and Sarkar, 2004) at ca. 3100 Ma. Calculations following the method suggested by Condie and Potts (1969) and Condie (1973), from Rb-Sr distribution and the silica normalized K<sub>2</sub>O content of the Dhanjori volcanic rocks, suggest that the crust was 15 to 20 km thick (Mazumder et al., 2000, their Fig. 4b, and Table 1) at ca. 2100 Ma (Roy et al., 2002a). Cooling down of the vast volume of Singhbhum granite may have induced an isostatic readjustment. The associated tensional regime and deep-seated fractures controlled the formation of the Dhanjori basin (Roy et al., 2002a; Mazumder, 2002; Mazumder and Sarkar, 2004). Roy et al. (2002a) reported an age of 2072±106 Ma (MSWD 1.56) based on Sm-Nd isotopic studies of the Upper Dhanjori basaltic to gabbroic rocks from the Rakha Mines area (Figs. 2 and 3). Lack of precise age data is the major impediment to infer the time of basin formation and initiation of Dhanjori sedimentation.

The Dhanjori Formation is entirely terrestrial, dominantly fluvial. Mineralogically and texturally immature clastics form the major components. There are coarser grained remnants of an alluvial fan complex at the base of the formation, whereas the rest of the unit is almost entirely constituted by finingupward fluvial cycles (Mazumder, 2002; Mazumder and Sarkar, 2004). An event of basin tilting and volcanic eruption intervened and resulted in a second phase of Dhanjori sedimentation, although the general fluvial depositional framework remained unaltered (Mazumder and Sarkar, 2004, p. 283; Fig. 3). The two members of the Dhanjori Formation display different palaeocurrent trends related to fluvial response to basin tilting (Fig. 3; see Mazumder and Sarkar, 2004). In the lower member spatial variability in palaeocurrent directions occurred as a consequence of fan development. Unlike the first phase, the second phase of fluvial deposition incorporates profuse volcanics and accompanying pyroclastic and epiclastic deposits. These volcanic and volcaniclastic rocks might have locally blocked the river courses resulting in shortlived lacustrine deposition (see Mazumder and Sarkar, 2004, pp. 278-279). Composition of the volcanic rocks varies upward from ultramafic to mafic (Gupta et al., 1985; Gupta and Basu, 1991, 2000; Mazumder and Sarkar, 2004). The Dhanjori volcanism took place in an intracontinental rift setting as is evident from the interbedded terrestrial deposits. Interbedded volcanic and volcaniclastic rocks at different stratigraphic levels suggest episodic volcanic eruption and an increasingly important influence of volcanism on sedimentation (Mazumder and Sarkar, 2004).

The Dhanjori sedimentation ended with a major transgression (Bose et al., 1997; Mazumder et al., 2000). As a consequence, the overlying Chaibasa sea over-stepped the Dhanjori Formation and onlapped the granitic basement at the southeastern corner of the study area (Fig. 2). Relative sea level rise was a prerequisite and that was possibly due to basin subsidence. The transgressive lag (Fig. 7a; cf. Cattaneo and Steel, 2003) at the contact between the two formations thins and fines westward, i.e., seaward (cf. Bose et al., 1997; Mazumder, 2002). In the lower part of the Chaibasa Formation around Singpura (Fig. 2) relatively poorly sorted tide-affected nearshore sandstones pass westward into offshore shales (Mazumder, 2002). The upward facies transition from sandstone to shale in the middle part of the Chaibasa Formation in the Ghatshila-Moubhandar sector (Figs. 2 and 7a,b) is generally gradational because of intervention of the heterolithic facies. In significant contrast, the upward transition is sharp in the absence of the heterolithic facies (Bose et al., 1997, their Fig. 2a, b; Mazumder, 2002). The depositional cycles defined by successive such sharp transitions are thus

separated from each other by marine flooding surfaces (offshore shale). The sandstone facies units developed gradationally over the heterolithic facies, have progradational bedforms predominant at their bases, and aggradational bedforms at their tops (Bose et al., 1997; Mazumder, 2002). A low rate of rise in relative sea level was apparently followed by a relatively enhanced rate of rise. Then, with the sharp upward transition from the sandstone directly to the shale facies, a further enhancement in the rate of rise in relative sea level is inferred (Mazumder, 2002). The Chaibasa succession thus seems to be overall transgressive, but was intermittently punctuated by shortterm lowstands (Mazumder et al., 2000). These punctuations were possibly owed to a fluctuating rate of the overall transgression (cf. Cattaneo and Steel, 2003). Although the shale facies of the Ghatshila-Dhalbhumgarh sector are devoid of wave imprint and evidence for subaerial exposure (Fig. 2; see Bose et al., 1997, their Fig. 1, pp. 74-78), the shale facies of the Galudih-Deoli sector and those lying further north bear superimposed ripples and desiccation cracks (Fig. 2; Bhattacharya, 1991, his Figs. 6, 12). This implies that the Upper Chaibasa shale facies is of intertidal origin (Bhattacharya, 1991; Bhattacharya and Bandyopadhaya, 1998; cf. Eriksson, 1979; Reineck and Singh, 1980; Eriksson et al., 1994, pp. 57-58), indicating thereby progressive shallowing of the palaeogeographic setting during the terminal phase of Chaibasa sedimentation. This is further corroborated by regional ground gravity surveys over the Precambrian terrain of eastern India (Verma et al., 1978, 1984, 1996; see also Gupta and Basu, 2000, pp. 211-218, for a review). Analysis of the gravity field over north Singhbhum clearly shows two prominent gravity low areas (-36 m. Gal) on the Deoli and Galudih, in contrast to a prominent gravity high (-15)to -20 m. Gal) displayed by Proterozoic supracrustals to the north of the Singhbhum Shear Zone, indicating thereby basement highs and relatively smaller thickness of supracrustal cover there (see Gupta and Basu, 2000, p. 213, their Fig. 16a).

Soft sediment deformation structures (cf. Maltman, 1984, 1994) are abundant in the Chaibasa Formation, in short but laterally persistent selective stratigraphic intervals separated by undeformed intervals, disregarding any lithological bias (Bose et al., 1997; Bhattacharya and Bandyopadhaya, 1998; Mazumder, 2002). These include pillows, multilobate convolute structures (Fig. 15a), slump folds (Fig. 15b), slump scars, (Fig. 15c), penecontemporaneous thrusts (Fig. 15d), and overturned cross-bedding (Fig. 15e). Although these structures are by themselves not diagnostic of any specific triggering mechanism, their abundance clearly suggests deposition in a tectonically active basin (Bhattacharya and Bandyopadhaya, 1998; Mazumder, 2002). Almost all the structures except overturned cross-bedding occur in the facies deposited below the storm wave base, for which a triggering mechanism other than an earthquake is very unlikely (Mazumder, 2002). Bhattacharya and Bandyopadhaya (1998) interpreted some of these structures as seismites (cf. Seilacher, 1984). Paucity and abundance of soft sediment deformation structures in the lower and upper part of the Chaibasa Formation, respectively, suggest that the marine shelf became considerably narrower in the later phase of Chaibasa depositional history (Mazumder, 2002). Destabilized shelf clastics, consequently, frequently slumped down the slope and, on liquefaction, gave rise to finegrained mass flows into the basin.

The upward transition from the marine Chaibasa Formation to the terrestrial (fluvial-aeolian) Dhalbhum Formation indicates relative sea level fall and thus, subaerial exposure of the depositional surface (i.e., higher continental freeboard, cf. Wise, 1972; Eriksson, 1999). The Chaibasa-Dhalbhum contact therefore represents a sequence boundary (Eriksson et al., 1999; Mazumder et al., 2000; Mazumder, 2003; cf. Posamantier and Vail, 1988). From magnetotelluric studies, Shalivahan and Bhattacharya (2002, pp. 1261-1262) estimated that the granitic crust is ca. 23 km thick in the northwestern part of the Singhbhum craton, towards the Dalma volcanic belt, as compared to ca. 38 km thick granitic crust at the southeastern end. The crustal thinning has been attributed to a much younger (~1600 Ma) plume magmatism in the Dalma volcanic belt (Roy et al., 2002b; Shalivahan and Bhattacharya, 2002). As Kent (1991) pointed out, the initial thermal input of the plume results in gentle doming and low-extension factor rifting, possibly accompanied by subsequent thinning of the subcontinental lithosphere. Such upliftment (doming) as a consequence of mantle plume upwelling may allow the establishment of a well-defined drainage network and sediment dispersal




Fig. 15. (a) Multilobate convolute structure within the deep sea Chaibasa shale (pencil length 15 cm). (b) Slump fold within the Chaibasa heterolithic facies (after Bose et al., 1997; pen length 12 cm). (c) Slump scar within the Chaibasa heterolithic facies (scale length 16 cm). (d) Penecontemporaneous intrastratal thrust within the deep sea Chaibasa shale (pen length 13 cm). (e) Overturned cross-bedding within the fine-grained Chaibasa sandstone (scale length 16 cm).

pattern (cf. Cox, 1989; Kent, 1991). Progressive shallowing of the palaeogeographic setting from offshore deep marine (Bose et al., 1997) to shallow intertidal (Bhattacharya, 1991; Bhattacharya and Bandyopadhaya, 1998) during the terminal phase of Chaibasa sedimentation, and its transition to the Dhalbhum terrestrial (fluvial-aeolian, Mazumder, 2003; Simpson et al., 2004) depositional setting, indicate that such gentle crustal doming indeed took place prior to the commencement of volcanism (Eriksson et al., 1999; Mazumder et al., 2000; Mazumder, 2002; cf. Rainbird, 1993; He et al., 2003; Mazumder, 2004a). As a consequence, the continental freeboard (elevation of the continent above the mean sea level, cf. Wise, 1972; Eriksson, 1999) was higher. Interestingly, the palaeocurrent pattern as determined by Naha and Ghosh (1960; see also Bose, 1994, p. 336) from the Dhalbhum Formation close to the southern flank of the Dalma volcanic belt, is southward-oriented, in contrast to the northward palaeocurrent trend of the underlying Chaibasa (south of Dalma Formation, cf. Naha, 1961; Bose et al., 1997) and overlying Chandil sandstones (north of the Dalma Formation, cf. Dunn and Dey, 1942, p. 331; Bhattacharya, 1992; authors own unpublished data). It must be noted that bimodal volcanism (basalt-rhyolite) is a common plumerelated product (cf. Hatton, 1995; Eriksson et al., 2002; P.G. Eriksson, personal communication, 2004) and therefore occurrence of acidic volcanic and volcaniclastic rocks within the Dalma volcanic belt and further north (Chandil Volcanics) is not inconsistent with the plume model as argued by Bose (1994, p. 329). Available sedimentological, stratigraphic, geochemical and geophysical data thus strongly support that the Dalma volcanism was a consequence of mantle plume upwelling in a continental rift setting (cf. Kent, 1991).

Zhao et al. (2002) postulated that amalgamation of Archaean to Palaeoproterozoic cratonic blocks took place during a global collisional orogeny at 2100-1800 Ma. It has also been proposed that the collision between the Southern and Northern Indian cratonic blocks (cf. Eriksson et al., 1999; Mazumder et al., 2000) resulting in the formation of the Indian craton took place during a poorly defined period between 2100 and 1700 Ma as part of this global collisional event (Zhao et al., 2002, p. 141; Zhao et al., 2003a). Contrary to the global collisional event at ca. 2100-1800 Ma, the Singhbhum Late Palaeoproterozoic volcano-sedimentary successions document their generation in an intracontinental extensional tectonic regime (Gupta et al., 1980; Roy et al., 2002a; Eriksson et al., 1999; Mazumder et al., 2000; Mazumder, 2002; Mazumder and Sarkar, 2004). The ~2100 Ma Dhanjori volcanism took place in an intracontinental rift setting as is clear from the interbedded terrestrial deposits (Mazumder and Sarkar, 2004). The Mesoproterozoic (~1600 Ma) Dalma plume was possibly part of a global thermal perturbation that affected pre-1600 Ma landmasses during which lithospheric thinning, sedimentation, and crustal melting/anatexis took place in all major cratonic provinces including Singhbhum (cf. Roy et al., 2002b and references

therein). The entire rift-related volcano-sedimentary succession south of the Dalma volcanic belt and comprising the Dhalbhum, Chaibasa and Dhanjori Formations extended further southward towards the Archaean Singhbhum Granite batholith complex as a consequence of uplift associated with the Dalma plume at ca. 1600 Ma. The Singhbhum Granite batholith acted as a rigid body (cf. Sengupta and Mukhopadhaya, 2000) and gave rise to a compressional stress regime. Inversion of continental rift basins during compression is common (cf. Ziegler et al., 1995; Hansen and Nielsen, 2003; Turner and Williams, in press). As a consequence of this ~1600 Ma compression, the Late Palaeoproterozoic volcanosedimentary successions were deformed and metamorphosed, and shearing/thrusting took place along the pre-existing weak zone close to the Singhbhum Granite complex (SSZ). Sengupta and Mukhopadhaya (2000, p. 55) suggested that the end of the thrusting event postdates the eruption/consolidation age of the Dalma-Chandil volcanogenic sequence at ca. 1500 Ma. The silica-undersaturated intrusive synites (Fig. 14b) occurring to the north of the Dalma volcanic belt were possibly derived by fractionation of the alkaline magma component of the Dalma volcanism (Bhattacharya, 1992). Absence of any pervasive planar or linear fabric (except excellent compositional banding, Fig. 14c) in these rocks, and truncation of the structural planes in the surrounding metasedimentary country rocks against the contact of these intrusive bodies, indicate that they were emplaced in an anorogenic setting (cf. Bhattacharya, 1993).

#### Acknowledgements

I am honoured to have the opportunity to contribute this paper for this special volume dedicated to Prof. Pradip K. Bose and I thank Prof. P. G. Eriksson for the invitation. I spent 8 years (1994–2002) with Prof. Bose as one of his associates and worked on the sedimentation history of the Dhanjori and Chaibasa formations for my PhD dissertation. Some of the ideas presented in this paper actually emerged out of discussions with him, both in the field and laboratory. However, I am solely responsible for the conclusions made in this paper. Thanks are also due to the members of the Sedimentology Group, Jadavpur University, particularly Dr. S. Sarkar for his help. I am grateful to the late Prof. Sukomol K. Chanda and to Prof. P.K. Bhattacharya for their suggestions and advice and Professors P.G. Eriksson, K.A. Eriksson, P. L. de Boer, D.G.F. Long, B. Krapez, W.U. Mueller and M. Arima for their critical comments on various aspects of this paper. Sanjoy Ghosh and Abhik Kundu provided assistance in the field during the 1999 and 2002 field seasons, respectively. Prof. J.R. Chiarenzelli and Dr. S.K. Acharyya provided helpful reviews of an earlier version of this paper. The Department of Geological Sciences, Jadavpur University, the Department of Geology at Asutosh College and the Graduate School of Environment and Information Science, Yokohama National University provided necessary infrastructural facilities; the Japan Society for the Promotion of Science (JSPS) provided necessary financial support (ID P02314) to complete this work. I gratefully acknowledge the motivation and moral support I received from my wife Sumana and daughter Sreelekha.

#### References

- Acharyya SK. Greenstones from Singhbhum craton, their Archaean character, oceanic crustal affinity and tectonics. Proc Natl Acad Sci, India, Sect A 1993;63:211–22.
- Acharyya SK. The nature of Mesoproterozoic Central Indian Tectonic Zone with exhumed and reworked older granulites. Gondwana Res 2003a;6:197–214.
- Acharyya SK. A plate tectonic model for Proterozoic Crustal evolution of Central Indian Tectonic Zone. Gondwana Geol Mag 2003b;7:9–31.
- Allen JRL, Banks NL. An interpretation and analysis of recumbent-folded deformed cross-bedding. Sedimentology 1972;19:257-83.
- Archer AW, Kvale EP, Johnson HR. Analysis of modern equatorial tidal periodicities as a test of information encoded in ancient tidal rhythmites. In: Smith DG, Reinson GE, Zaitlin BA, Rahmani RA, editors. Clastic tidal sedimentology. Can Soc Pet Geol, Mem, vol. 16. 1991. p. 189–96.
- Banerjee PK. Revision of the stratigraphy, structure and metamorphic history of the Gangpur Series, Sundergarh District, Orissa. Rec Geol Surv India 1967;95:327–36.
- Banerjee PK. Stratigraphy, petrology and geochemistry of some Precambrian basic volcanic and associated rocks of Singhbhum District, Bihar and Mayurbhanj and Keonjhar districts, Orissa. Mem Geol Surv India 1982;111 [54 pp.].
- Basu A. Structure and stratigraphy in and around SE-part of Dhanjori Basin, Singhbhum, Bihar. Rec Geol Surv India 1985;113:59–67.

- Basu AR, Ray SL, Saha AK, Sarkar SN. Eastern Indian 3800million-year-old crust and early mantle differential. Science 1981;212:1502-6.
- Bhattacharya HN. A reappraisal of the depositional environment of the Precambrian metasediments around Ghatshila-Galudih, Eastern Singhbhum. J Geol Soc India 1991;37:47–54.
- Bhattacharya S. Evolution of Singhbhum mobile belt by continental rifting and implications of the geochemistry of Purulia amphibolites. Indian J Earth Sci 1992;19:9–17.
- Bhattacharya S. An anorogenic alkaline suite from Singhbhum Mobile belt in South Purulia. WB Indian Miner 1993;47:67–72.
- Bhattacharya HN, Bandyopadhaya S. Seismites in a Proterozoic tidal succession, Singhbhum, Bihar, India. Sediment Geol 1998;119:239–52.
- Bhattacharya DS, Bhattacharyya TK. Geological and geophysical investigations of a basaltic layer in Archaean terrain of eastern India. Bull Geol Soc Am 1970;81:3073–8.
- Bhattacharya C, Chaudhuri K. Foid syenites and sodic schists from Sushina Hill, Purulia Dt. WB Indian J Earth Sci 1986;13: 339–42.
- Bhattacharya DS, Dasgupta D. Chemical clues to the origin of Basic fragments embedded in a basaltic suite of the Precambrian Metamorphic terrain of Singhbhum, eastern India. Contrib Mineral Petrol 1979;71:177–83.
- Bhattacharya BB, Shalivahan. The electric Moho underneath Eastern Indian craton. Geophys Res Lett 2002;29(10):14/1-4.
- Blackburn WH, Srivastava DC. Geochemistry and tectonic significance of the Ongarbira metavolcanic rocks, Singhbhum district, India. Precambrian Res 1994;67:181–206.
- Blair TC, McPherson JG. Alluvial fans and their natural distinction from rivers based on morphology, hydraulic processes, sedimentary processes, and facies assemblages. J Sediment Res 1994;A64:450–89.
- Bose MK. Sedimentation pattern and tectonic evolution of the Proterozoic Singhbhum Basin in the eastern Indian shield. Tectonophysics 1994;231:325–46.
- Bose MK. Mafic-ultramafic magmatism in the eastern Indian craton—a review. Spec Publ Geol Surv India 2000;55:227-58.
- Bose PK, Chakraborty PP. Marine to fluvial transition: Proterozoic Upper Rewa Sandstone, Maihar, India. Sediment Geol 1994; 89:285–302.
- Bose MK, Chakraborti MK, Saunders AD. Petrochemistry of the lavas from Proterozoic Dalma volcanic belt, Singhbhum, eastern India. Geol Rundsch 1989;78:633–48.
- Bose PK, Mazumder R, Sarkar S. Tidal sandwaves and related storm deposits in the transgressive Protoproterozoic Chaibasa Formation, India. Precambrian Res 1997;84:63–81.
- Cas RAF, Wright JV. Volcanic successions. London: Allen and Unwin; 1987. 528 pp.
- Cattaneo A, Steel RJ. Transgressive deposits: a review of their variability. Earth-Sci Rev 2003;62:187–228.
- Catuneanu O, Eriksson PG. The sequence stratigraphic concept and the Precambrian rock record: an example from the 23–21 Ga Pretoria Group, Kaapvaal craton. Precambrian Res 1999;97: 215–51.
- Chakraborti MK. On the pyroclastic rocks of Dalma volcanic sequence, Singhbhum, Bihar. Indian J Earth Sci 1980;7:216–22.

- Chakraborti MK, Bose MK. Evaluation of the tectonic setting of Precambrian Dalma volcanic belt, eastern India using trace element data. Precambrian Res 1985;28:253–68.
- Chakraborty KL. A comprehensive geological review of the Precambrian banded iron formation (BIF) of Bihar and Orissa, eastern India. Indian J Geol 1996;68:211–36.
- Chakraborty KL, Majumder T. Geological aspects of the banded iron formation of Bihar and Orissa. J Geol Soc India 1986;28:109-33.
- Chattopadhaya S, Ray B. Evidence of felsic volcanism associated with Ongerbira Volcanics, Singhbhum, Bihar. Indian Miner 1997;51:239–46.
- Chaudhuri AK, Pal AB. Structural history as an aid in Precambrian stratigraphic correlation: an example from the Gangpur group in Eastern India. J Geol Soc India 1983;24:522–32.
- Collinson JD. Alluvial sediments. In: Reading HG, editor. Sedimentary environments: process, facies and stratigraphy. 3rd edition. Oxford: Blackwell Science; 1996. p. 37–82.
- Collinson JD, Thompson DB. Sedimentary structures. London: Allen and Unwin; 1989. 194 pp.
- Condie KC. Archaean magmatism and crustal thickening. Geol Soc Am Bull 1973;84:2981–92.
- Condie KC. Plate tectonics and crustal evolution. 4th edition. Oxford: Butterworth-Heinmann; 1997. 282 pp.
- Condie KC, Potts MJ. Calc-alkaline volcanism and the thickness of the early Precambrian crust in North America. Can J Earth Sci 1969;6:1179–84.
- Cox KG. Mantle plumes and continental flood basalts: supporting evidence from drainage patterns. Nature 1989;342:873–7.
- Cristie-Blick N, Grotzinger JP, Von Der Borch CC. Sequence stratigraphy in Proterozoic successions. Geology 1988;16: 100-4.
- Das S. Depositional framework of the sandy mid-fan complexes of the Proterozoic Chaibasa Formation, E Singhbhum, Bihar discussion. J Geol Soc India 1997;50:541–57.
- Dasgupta S, Sen P, Chatterjee D, Raina VK. Archaean evolutionary history of the Singhbhum crustal province, eastern India. Indian Miner 1992;46:231–6.
- De A. Precambrian Dalma Dhanjori volcanicity of E India and its stratigraphic significance. Proc Int Geol Congr 1964;10:59–70.
- De Boer PL, Oost AP, Visser MJ. The diurnal inequality of the tide as a parameter for recognising tidal influences. J Sediment Petrol 1989;59:912–21.
- Devaney JR. Discussion of selected techniques and problems in the field mapping and interpretation of Archaean clastic metasedimentary rocks of the Superior province, Canada. In: Eriksson PG, Altermann W, Nelson DR, Mueller WU, Cateneau O, editors. The Precambrian Earth: tempos and events. Developments in precambrian geology, vol. 12. Amsterdam: Elsevier; 2004. p. 625–31.
- Dillard KA, Simpson EL, Noto RC, Wizevich M. Characterization of fluvial deposits interbedded with flood basalts, Neoproterozoic Catcotin Formation, central Applachians, USA. Precambrian Res 1999;97:115–34.
- Dunn JA. Geology of north Singhbhum including parts of Ranchi and Manbhum districts. Mem Geol Surv India 1929; 54:1–166.

- Dunn JA, Dey AK. The geology and petrology of Eastern Singhbhum and surrounding areas. Mem Geol Surv India 1942;69(2):281–456.
- Eriksson KA. Marginal marine depositional processes from the Archaean Moodies Group, Barberton Mountain Land, South Africa: evidence and significance. Precambrian Res 1979;8: 153–82.
- Eriksson PG. Sea level changes and the continental freeboard concept: general principles and application to the Precambrian. Precambrian Res 1999;97:143–54.
- Eriksson KA, Simpson EL. Quantifying the oldest tidal record: the 32 Ga Moodies Group, Barberton Greenstone Belt, South Africa. Geology 2000;28:831–4.
- Eriksson KA, Simpson EL. Precambrian tidalites: recognition and significance. In: Eriksson PG, Altermann W, Nelson DR, Mueller WU, Cateneau O, editors. The Precambrian Earth: tempos and events. Developments in precambrian geology, vol. 12. Amsterdam: Elsevier Science; 2004. p. 631–42.
- Eriksson KA, Kidd WSF, Krapez B. Basin analysis in regionally metamorphosed and deformed early Archaean terrains: examples from southern Africa and western Australia. In: Klienspehn KL, Paola C, editors. New perspective in basin analysis. New York: Springer; 1988. p. 372–404.
- Eriksson KA, Krapez B, Fralick PW. Sedimentology of Archaean greenstone belts: signatures of tectonic evolution. Earth-Sci Rev 1994;37:1–88.
- Eriksson PG, Condie KC, Tirsgaard H, Muller WU, Altermann W, Catuneanu O, et al. Precambrian clastic sedimentation systems. Sediment Geol 1998;120:5–53.
- Eriksson PG, Mazumder R, Sarkar S, Bose PK, Altermann W, van der Merwe R. The 27–20 Ga volcano-sedimentary record of Africa, India and Australia: evidence for global and local changes in sea level and continental freeboard. Precambrian Res 1999;97:269–302.
- Eriksson PG, Martins-Neto MA, Nelson DR, Aspler L, Chiarenzelli JR, Catuneanu O, et al. An introduction to Precambrian Basins: their characteristics and genesis. Sediment Geol 2001;141–142:1–35.
- Eriksson PG, Condie KC, van der Westhuizen W, van der Merwe R, de Bruiyn H, Nelson DR, et al. Late Archaean superplume events: a Kaapvaal-Pilbara perspective. J Geodyn 2002;34:207–47.
- Eriksson PG, Altermann W, Nelson DR, Mueller WU, Catuneanu O, editors. The Precambrian Earth: tempos and events. Developments in precambrian geology, vol. 12. Amsterdam: Elsevier Science; 2004. 941 pp.
- Fisher RV, Schminke HV. Pyroclastic rocks. Berlin: Springer-Verlag; 1984. 472 pp.
- Fritz WJ, Howells W. A shallow marine volcaniclastic facies model: an example from sedimentary rocks bounding the subaqueously welded Ordovician Garth Tuff, North Wales, UK. Sediment Geol 1991;74:217–40.
- Gaal G. Precambrian Flysch and Molasse—tectonics and sedimentation around Rakha Mines and Jaikan in Singhbhum District, Bihar, India. Proc 22nd Int Geol Congr 1964:331–56.
- Ghosh SK. Structural, metamorphic and migmatitic history of the area around Kuilapal, eastern India. Q J Geol, Min Metall Soc India 1963;35:211–34.

- Ghosh SK, Chatterjee BK. Depositional mechanism as revealed from grain-size measures of the Paleoproterozoic Kolhan siliciclastics, Keonjhar district, Orissa, India. Sediment Geol 1994;89:181–96.
- Ghosh SK, Lahiri S. Morphology and penecontemporaneous interpenetrative contortions and their modification by diastrophic movements in the Ghatshila-Galudih area, Singhbhum, Eastern India. Structure and Tectonics of the Precambrian Rocks. Rec Res Geol, vol. 10. Delhi: Hindustan Publishing Corporation; 1983. p. 144–57.
- Ghosh SK, Sengupta S. Progressive development of structures in a ductile shear zone. J Struct Geol 1987;9:277–87.
- Ghosh SK, Sarkar SC, Sengupta S. A field guide for Ghatshila and neighbouring mineral belt COSIP-ULP in geology. Kolkata: Jadavpur University; 1985. 87 pp.
- Goodwin AM. Principles of precambrian geology. London: Academic Press; 1996. 327 pp.
- Goswami JN, Mishra S, Wiedenbeck M, Ray SL, Saha AK. 355 Ga old zircon from Singhbhum-Orissa iron ore craton, eastern India. Curr Sci 1995;69:1008–11.
- Gupta A, Basu A. Evolutionary trend of the mafic–ultramafic volcanism in the Proterozoic North Singhbhum mobile belt. Indian Miner 1991;45:273–83.
- Gupta A, Basu A. North Singhbhum Proterozoic mobile belt Eastern India—a review. Spec Publ - Geol Surv India 2000;55:195–226.
- Gupta A, Basu A, Ghosh PK. The Proterozoic ultramafic and mafic lavas and tuffs of the Dalma greenstone belt, Singhbhum, eastern India. Can J Earth Sci 1980;17:210–31.
- Gupta A, Basu A, Srivastava DC. Mafic and ultramafic volcanism of Ongarbira greenstone belt, Singhbhum, Bihar. J Geol Soc India 1981;22:593–6.
- Gupta A, Basu A, Ghosh PK. Ultramafic volcaniclastics of the Precambrian Dalma volcanic belt, Singhbhum, Eastern India. Geol Mag 1982;119:505–10.
- Gupta A, Basu A, Singh SK. Stratigraphy and petrochemistry of Dhanjori Greenstone belt, Eastern India. Q J Geol, Min Metall Soc India 1985;57:248–63.
- Hansen DL, Nielsen SB. Why rifts invert in compression. Tectonophysics 2003;373:5-24.
- Hatton CJ. Mantle plume origin for the Bushveld and Ventersdorp magmatic provinces. J Afr Earth Sci 1995;21:571-7.
- He B, Xu YG, Chung SL, Xiao L, Wang Y. Sedimentary evidence for a rapid, kilometer-scale crustal doming prior to the eruption of the Emeishan flood basalts. Earth Planet Sci Lett 2003;213:391–405.
- Iyenger SVP, Alwar MAA. The Dhanjori eugeosyncline and its bearing on the Stratigraphy of Singhbhum, Keonjhar and Mayurbhanj district DN Wadia Commem Vol. Min Geol Metall Inst 1965:138–62.
- Joy S, Saha D. Dynamically recrystallised quartz c-axis fabrics in greenschist facies quartzites, Singhbhum shear zone and its footwall, eastern India—influence of high fluid activity. J Struct Geol 2000;22/6:777–93.
- Kent R. Lithospheric uplift in eastern Gondwana: evidence for a long-lived mantle plume system? Geology 1991;19:19–23.
- Kocurek G. Desert Aeolian systems. In: Reading HG, editor. Sedimentary environments: processes, facies and stratigraphy. 3rd edition. Oxford: Blackwell Science; 1996. p. 125–53.

- Krishna Rao N, Agarwal SK, Rao GVU. Lead isotopic ratio of uraninites and the age of uranium mineralisation in Singhbum Shear Zone, Bihar. J Geol Soc India 1979;20:124–7.
- Krishnan MS. The geology of Gangpur State, Eastern States. Mem Geol Surv India 1937;71 [181 pp.].
- Maltman AJ. On the term "soft-sediment deformation". J Struct Geol 1984;6:589–92.
- Maltman AJ. The geological deformation of sediments. London: Chapman & Hall; 1994. p. 362.
- Mathur SM. Turbidites and sedimentary structures from Chaibasa Stage, iron ore series. Proc 47th Indian Sci Cong, Pt III (Abs); 1960. p. 362.
- Mazumder R. Depositional framework of the sandy midfan complexes of the Proterozoic Chaibasa Formation, E Singhbhum, Bihar—discussion. J Geol Soc India 1998;51:830–1.
- Mazumder R. Imprint of wave reworking in the early Proterozoic Chaibasa Formation. J Geol Soc India 1999;53:615.
- Mazumder R. Turbulence–particle interactions and their implications for sediment transport and bedform mechanics under unidirectional current: some recent developments. Earth-Sci Rev 2000;50:113–24.
- Mazumder R. Sedimentation history of the Dhanjori and Chaibasa Formations, eastern India and its implications. PhD thesis (unpubl.), Jadavpur University, Kolkata, India; 2002. 119 pp.
- Mazumder R. Correlations between the Eastern Block of the North China Craton and the South Indian Block of the Indian Shield: an Archaean to Palaeoproterozoic link—comment. Precambrian Res 2003;127:379–80.
- Mazumder R. Large igneous province, mantle plume and uplift: a case study from Dhanjori Formation, India; 2004a. http://www.mantleplumes.org/Dhanjori.html.
- Mazumder R. Implications of lunar orbital periodicity from the Chaibasa tidal rhythmite (India) of late Paleoproterozoic age. Geology 2004b;32:841-4.
- Mazumder R, Arima M. Proterozoic events in the Singhbhum crustal province. Extended abstract, Gondwana Res 2004; 7(45):1343-5.
- Mazumder R, Arima M. Tidal rhythmites and their implications. Earth-Sci Rev 2005;69:79–95.
- Mazumder R, Sarkar S. Sedimentation history of the Palaeoproterozoic Dhanjori Formation, Singhbhum, eastern India. Precambrian Res 2004;130:269–89.
- Mazumder R, Bose PK, Sarkar S. A commentary on the tectonosedimentary record of the pre-20Ga continental growth of India vis a vis a pre-Gondwana Afro-Indian supercontinent. J Afr Earth Sci 2000;30:201–17.
- Miall AD. A review of braided river depositional environments. Earth-Sci Rev 1977;13:1-62.
- Miall AD. The geology of fluvial deposits: sedimentary facies, basin analysis and petroleum geology. Berlin: Springer-Verlag; 1996. 582 pp.
- Mishra S, Deomurari MP, Widenbeck M, Goswami JN, Ray SL, Saha AK. <sup>207</sup>Pb/<sup>206</sup>Pb zircon ages and the evolution of the Singhbhum craton, eastern India: an ion microprobe study. Precambrian Res 1999;93:139–51.
- Mukhopadhaya D. Precambrian stratigraphy of Singhbhum—the problems and prospects. Indian J Earth Sci 1976;3:208–19.

- Mukhopadhaya D. The Singhbhum Shear Zone and it's place in the Evolution of the Precambrian mobile belt of North Singhbhum. Proc seminar on Crustal evolution of the Indian Shield and its bearing on metallogeny. Indian J Earth Sci, Seminar Vol; 1984. p. 205–12.
- Mukhopadhaya D. Precambrian plate tectonics in the eastern Indian shield. In: Sychanthavog SPH, editor. Crustal evolution and orogeny. Oxford: IHB Publ. Co.; 1990. p. 75–100.
- Mukhopadhaya D. Evolution of the Precambrian Terrane of Singhbhum. Extended Abs, symp on mantle dynamics and its relation to earthquakes and volcanism, Calcutta; 1994. p. 45–8.
- Mukhopadhaya D. The Archaean nucleus of Singhbhum: the present state of knowledge. Gondwana Res 2001;4:307–18.
- Mukhopadhaya D, Dutta DR. Structures in Roro ultramafics and their country rocks, Singhbhum district, Bihar. In: Roy SS, editor. Structure and tectonics of Precambrian rocks. Recent researches in geology, vol. 10. New Delhi: Hindustan Publ; 1983. p. 100–9.
- Mukhopadhaya D, Ghosh AK, Bhattacharya S. A reassessment of the Structures in the Singhbhum shear zone. Bull Geol Min Metall Soc India 1975;48:49–67.
- Mukhopadhaya D, Bhattacharya T, Chakraborty T, Dey AK. Structural pattern in the Precambrian rocks of Sonua-Lotapahar region, North Singhbhum, eastern India. Proc Indian Acad Sci, Earth Planet Sci 1990;99:249–68.
- Mueller WU, Corcoran PL. Volcano-sedimentary processes operating on a marginal continental arc: the Archean Raquette Lake Formation, Slave Province, Canada. Sediment Geol 2001; 141–142:169–204.
- Mueller WU, Garde AA, Stendal H. Shallow-water, eruption-fed, mafic pyroclastic deposits along a Paleoproterozoic coastline: Kangerluluk volcano-sedimentary sequence, southeast Greenland. Precambrian Res 2000;101:163–92.
- Myers JS. Isua enigmas: illusive tectonic, sedimentary, volcanic and organic features of the >37 Ga Isua Greenstone Belt, southwest Greenland. In: Eriksson PG, Altermann W, Nelson DR, Mueller WU, Catuneanu O, editors. The Precambrian Earth: tempos and events. Developments in precambrian geology, vol. 12. Amsterdam: Elsevier Science; 2004. p. 66–74.
- Naha K. Penecontemporaneous deformation in the Pre-Cambrian metasedimentary rocks in Dhalbhum, Bihar. Q J Geol, Min Metall Soc India 1959;XXVII:155–7.
- Naha K. Precambrian sedimentation around Ghatshila in east Singhbhum, eastern India. Proc Natl Inst Sci India 1961;27: 361–72.
- Naha K. Metamorphism in relation to stratigraphy, structure and movements in parts of east Singhbhum, Eastern India. Q J Geol, Min Metall Soc India 1965;37:41–88.
- Naha K, Ghosh SK. Archaean palaeogeography of E and N Singhbhum. Geol Mag 1960;97:436–9.
- Naik A. A revision of the stratigraphy of Chandiposh area in Eastern part of Sundergarh district, Orissa. Indian J Geol 2001;73:119-37.
- Pandey BK, Krishna V, Chabria T. An overview of the geochemical data on the rocks of Chhotanagpur gneiss–granulite complex and adjoining sedimentary sequences, eastern and central India. Abs, Proc International Seminar on crust in eastern and central

India (UNESCO-IUGS-IGCP 368). Bhubaneswar, India: Geol. Survey India; 1998. p. 131-5.

- Pettijohn FJ. Sedimentary rocks. 3rd ed. Tulsa, Oklahoma: Harper International. 628 pp.
- Posamantier HW, Vail PR. Eustatic controls on clastic deposition 1 Sequence and systems tract models. In: Wilgus CK, et al, editors. Sea level changes: an integrated approach. Spec Publ, vol. 42. Tulsa, Oklahoma: S.E.P.M.; 1988. p. 109–24.
- Rainbird RH. The sedimentary record of mantle plume uplift preceding eruption of the Neoproterozoic Natkusiak Flood basalt. J Geol 1993;101:305–18.
- Ramachandran TV, Raju KK. Geology and structure of southern Gangpur-Bonaigarh region, Sundergarh district, Orissa. Rec Geol Surv India 1982;112:13–20.
- Ray KK, Ghosh Roy AK, Sengupta S. Acid volcanic rocks between the Dalma volcanic belt and the Chhotanagpur Gneissic Complex, East Singhbhum and Purulia districts of Bihar and West Bengal. Indian Miner 1996;50:1–8.
- Reineck HE, Singh IB. Depositional sedimentary environments with reference to terrigenous clastics. 2nd ed. Berlin: Springer-Verlag; 1980. 549 pp.
- Roy A. Isotopic evolution of Precambrian mantle—a case study of Singhbhum-Orissa craton. PhD thesis (unpubl.), Indian School of Mines, Dhanbad; 1998.
- Roy A, Sarkar A, Jeyakumar S, Aggrawal SK, Ebihara M. Sm–Nd age and mantle characteristics of the Dhanjori volcanic rocks, Eastern India. Geochem J 2002a;36:503–18.
- Roy A, Sarkar A, Jeyakumar S, Aggrawal SK, Ebihara M. Mid-Proterozoic Plume-related thermal event in Eastern Indian Craton: evidence from trace elements, REE geochemistry and Sr–Nd isotope systematics of basic–ultrabasic intrusives from Dalma Volcanic Belt. Gondwana Res 2002b;5:133–46.
- Saha AK. Crustal evolution of Singhbhum-North Orissa, Eastern India. Mem - Geol Soc India 1994;27 [341 pp.].
- Sarkar SC. Geology and ore mineralisation of the Singhbhum Copper–uranium belt, eastern India. Calcutta: Jadavpur University; 1984. 263 pp.
- Sarkar SN. Multiple methods of dating in solving chronostratigraphic problems of Precambrian terrains of India—examples from Singhbhum-Orissa region, eastern India and Mukhopadhaya, central India. Indian J Geol 1995;67:89–109.
- Sarkar AN. Geochemistry and tectonic significance of the Ongarbira metavolcanic rocks, Singhbhum District, India—discussion. Precambrian Res 1996;76:115–6.
- Sarkar SC, Deb M. Dhanjori basalts and some related rocks. Q J Geol, Min Metall Soc India 1971;43:29–37.
- Sarkar SN, Saha AK. A revision of the Precambrian stratigraphy and tectonics of Singhbhum and adjacent region. Q J Geol, Min Metall Soc India 1962;34:97–136.
- Sarkar SN, Saha AK. The present status of the Precambrian stratigraphy, tectonics and geochronology of Singhbhum-Keonjhar-Mayurbhanj region, eastern India. Indian J Earth Sci 1997:37–65 [Prof. S. Ray Commem. Vol.].
- Sarkar SN, Ghosh D, Lambert RJ. Rb–Sr and lead isotopic studies on the soda granites from Mosaboni, Singhbhum Copper Belt, eastern India. Indian J Earth Sci 1986;13:101–16.

- Sarkar SC, Gupta A, Basu A. North Singhbhum Proterozoic mobile belt, Eastern India: its character, evolution and metallogeny. In: Sarkar SC, editor. Metallogeny related to Tectonics of the Proterozoic mobile belts. New Delhi: Oxford & IBH; 1992. p. 271–305.
- Sarkar S, Mazumder R, Bose PK. Changing bedform dynamics: some observations from Protoproterozoic Chaibasa Formation, eastern India. J Indian Assoc Sedimentol 1999;18:31–40.
- Seilacher A. Sedimentary structures tentatively attributed to seismic events. Mar Geol 1984;55:1–12.
- Sengupta S, Mukhopadhaya PK. Sequence of Precambrian events in the eastern Indian craton. Proceedings Int Sem, Precambrian Crust in eastern and central India, (UNESCO-IUGS-IGCP 368). Bhubaneswar: Geol. Survey India; 2000. p. 49–56.
- Sengupta S, Paul DK, Bishui PK, Gupta SN, Chakraborty R, Sen P. A geochemical and Rb–Sr isotopic study of Kuilapal granite and Arkasoni granophyre from the eastern Indian craton. Indian Miner 1994;48:77–88.
- Sengupta S, Acharyya SK, de Smith JB. Geochemistry of Archaean volcanic rocks from Iron Ore Supergroup, Singhbhum, eastern India. Proc Indian Acad Sci, Earth Planet Sci 1997;106:327–42.
- Sengupta S, Sarkar G, Ghosh-Roy AK, Bhaduri SK, Gupta SN, Mandal A. Geochemistry and Rb–Sr Geochronology of acid tuffs from the northern fringe of the Singhbhum craton and their significance in the Precambrian evolution. Indian Miner 2000;54:43–56.
- Shalivahan, Bhattacharya BB. Implications of novel results about Moho from magnetotelluric studies. Curr Sci 2002;83(10): 1259–64.
- Sharma M, Basu AR, Ray SL. Sm–Nd isotopic and geochemical study of the Archaean tonalite amphibolite association from the eastern Indian Craton. Contrib Mineral Petrol 1994;117:45–55.
- Simpson EL, Alkmim FF, Bose PK, Bumby AJ, Eriksson KA, Eriksson PG, et al. Sedimentary dynamics of Precambrian aeolianites. In: Eriksson PG, Altermann W, Nelson DR, Mueller WU, Catuneanu O, editors. The Precambrian earth: tempos and events. Developments in precambrian geology, vol. 12. Amsterdam: Elsevier Science; 2004. p. 642–57.
- Singh SP. Geochemistry of Acid volcanics of the Dalma Group, Singhbhum, Eastern India. J Geol Soc India 1997;49:437-41.
- Singh SP. Precambrian stratigraphy of Bihar. In: Paliwal BS, editor. The Indian Precambrian. Jodhpur, India: Scientific Publ.; 1998. p. 376–408.
- Turner JP, Williams GA. Sedimentary basin inversion and intraplate shortening. Earth-Sci Rev; in press.

- Verma RK, Mukhopadhaya M, Roy SK, Singh RPR. An analysis of gravity fields over northern Singhbhum. Tectonophysics 1978;44:41-63.
- Verma RK, Sharma A, Mukhopadhaya M. Gravity field over Singhbhum, its relationship to geology and tectonic history. Tectonophysics 1984;106:87–107.
- Verma RK, Subba Rao PDV, Mukhopadhaya M. Analysis of gravity fields over Singhbhum region and evolution of Singhbhum craton. Recent Res Geol 1996;16:123–33.
- Virnave SN, Mukhopadhaya TK, Krishnabadri NSR. On some aspects of Stratigraphy, Depositional environment and its bearing on Uranium mineralisation in parts of Singhbhum Shear Zone, Bihar. J Geol Soc India 1994;43:557–71.
- Visser MJ. Neap-spring cycles reflected in Holocene subtidal largescale bedform deposits: a preliminary note. Geology 1980;48: 543–6.
- Viswakarma RK, Ulabhaje AV. Sargipalli galenas: unusual leadisotope data from eastern India. Miner Depos 1991;26: 26-9.
- Williams GE. Late Precambrian tidal rhythmites in South Australia and the history of the Earth's rotation. J Geol Soc (Lond) 1989;146:97–111.
- Williams GE. Geological constraints on the Precambrian history of Earth's rotation and the Moon's orbit. Rev Geophys 2000;38: 37–59.
- Wise DU. Freeboard of continents through time. Geol Soc Am, Mem 1972;132:87–100.
- Yellur DD. Geochemical clues in the investigation of the tectonic environment of the Dalma greenstones, Bihar, India. Chem Geol 1977;20:345–63.
- Zhao GC, Cawood PA, Wilde SA, Sun M. Review of global 21–18 Ga orogens: implications for a pre-Rodinia supercontinent. Earth-Sci Rev 2002;59:125–62.
- Zhao G, Sun M, Wilde SA. Correlations between the Eastern Block of the North China Craton and the South Indian Block of the Indian shield: an Archaean to Palaeoproterozoic link. Precambrian Res 2003a;122:201–33.
- Zhao G, Sun M, Wilde SA. Correlations between the Eastern Block of the North China Craton and the South Indian Block of the Indian shield: an Archaean to Palaeoproterozoic link reply to comment by Rajat Mazumder. Precambrian Res 2003b;127:381–3.
- Ziegler PA, Cloetingh S, van Wees J-D. Dynamics of intra-plate compressional deformation: the Alpine foreland and other examples. Tectonophysics 1995;252:7–59.